

Mountains and the Sea: An Analysis of the 2010 Real Estate and Retail Sectors in the Metropolitan Region of Valparaíso–Viña del Mar, Chile

Authors: Borsdorf, Axel, and Hidalgo, Rodrigo

Source: Mountain Research and Development, 33(3): 332-338

Published By: International Mountain Society

URL: https://doi.org/10.1659/MRD-JOURNAL-D-11-00080.1

The BioOne Digital Library (<u>https://bioone.org/</u>) provides worldwide distribution for more than 580 journals and eBooks from BioOne's community of over 150 nonprofit societies, research institutions, and university presses in the biological, ecological, and environmental sciences. The BioOne Digital Library encompasses the flagship aggregation BioOne Complete (<u>https://bioone.org/subscribe</u>), the BioOne Complete Archive (<u>https://bioone.org/archive</u>), and the BioOne eBooks program offerings ESA eBook Collection (<u>https://bioone.org/esa-ebooks</u>) and CSIRO Publishing BioSelect Collection (<u>https://bioone.org/csiro-ebooks</u>).

Your use of this PDF, the BioOne Digital Library, and all posted and associated content indicates your acceptance of BioOne's Terms of Use, available at <u>www.bioone.org/terms-of-use</u>.

Usage of BioOne Digital Library content is strictly limited to personal, educational, and non-commercial use. Commercial inquiries or rights and permissions requests should be directed to the individual publisher as copyright holder.

BioOne is an innovative nonprofit that sees sustainable scholarly publishing as an inherently collaborative enterprise connecting authors, nonprofit publishers, academic institutions, research libraries, and research funders in the common goal of maximizing access to critical research.

Mountain Research and Development (MRD)

An international, peer-reviewed open access journal published by the International Mountain Society (IMS) www.mrd-journal.org

Mountains and the Sea: An Analysis of the 2010 Real Estate and Retail Sectors in the Metropolitan Region of Valparaíso–Viña del Mar, Chile

Axel Borsdorf¹* and Rodrigo Hidalgo²

* Corresponding author: axel.borsdorf@oeaw.ac.at
¹ Institute for Interdisciplinary Mountain Research, Austrian Academy of Sciences, Technikerstrasse 21a, 6020 Innsbruck, Austria
² Instituto de Geografía, Pontificia Universidad Católica de Chile, Av. Vicuña Mackenna 4860, Santiago, Chile

Open access article: please credit the authors and the full source.



Mountains and the sea are an ideal combination-not just for tourists but also for second homes and main homes of people who appreciate the amenities of both types of natural spaces. In the case of the Valparaíso-Viña del Mar

agglomeration, the short distance to the Chilean capital, Santiago; access to a World Heritage Site (the city center of Valparaíso); and access to the leisure facilities of Chile's most attractive coastal spa (Viña del Mar) complement the

Introduction

Living in the mountains and looking out to the sea appeals to many Chileans in search of amenities that combine the opportunities offered by the coastal cordillera and the endless but nicely structured beaches of the Pacific Ocean. Here, hiking, mountain biking, paragliding, golfing, fishing, and other mountain outdoor activities are possible, as well as bathing, wave and wind surfing, sailing, or sea fishing. Fresh air and breathtaking views of the ocean and the sunset complete the attraction of domiciles in these locations (Turistel 2008: 138-215).

The metropolitan region of Valparaíso-Viña del Mar, at the same latitude as the capital, Santiago-only an hour's drive away (120 km)-offers both. In addition, the city center of Valparaíso, with its funicular elevators, picturesque houses, and nice restaurants; the exclusive coastal resort of Viña del Mar, with its casino and many other facilities; and the fishing town of Concón, with fresh seafood and high dunes make, the conurbation a migration destination for many Chileans. So it is hardly surprising that the metropolitan region was able to incorporate 155,516 new inhabitants between 1992 and 2002 and another 219,315 between 2002 and 2010. This amounts to increases of 11.23% and 14.24%, respectively. In 2010 the population of the metropolitan region reached 1,759,167 inhabitants.

amenities offered by nature. This paper provides information on the dynamic real estate market and the growth of the commercial sector in this agglomeration. It shows that high prices for domiciles with a sea view have led to new urban development farther inland. Thus mountain amenities are becoming more attractive to people moving to the Pacific Coast; however, the ongoing housing development can hardly be considered to correspond to the objectives of sustainable urban development.

Keywords: Urban development; real estate market; amenities; Chile; Pacific Coast.

Peer-reviewed: May 2013 Accepted: June 2013

This inflow has greatly intensified real estate activity. Most affected are the municipalities of Viña del Mar and Concón, where parts of the more elegant residential districts, sea view platforms, and hinterland are only loosely built up. At the same time, the commercial and tourist infrastructure, the beautiful sandy beaches, and the walking trails in the nearby national park and biosphere reserve offer all the amenities that the capital often lacks. Even in the densely built-up city center of the port of Valparaíso, a designated United Nations Educational, Scientific, and Cultural Organization (UNESCO) World Heritage Site, urban regeneration measures have been set in motion that will increase the attraction of this municipality for affluent people.

For some time, real estate firms have acted as developers and become key drivers of urban development (Formiga 2005). This has inspired academics to take a closer look at urban development processes in general and the role of the real estate sector in particular (Siqueira Bueno 2005; Yáñez et al 2010), taking into account the informal networks of these real estate firms. Given the attractive location, the historical centers, and the picturesque landscape, issues such as shaping urban space, where to position projects, and the role of amenities such as landscape, leisure options, and infrastructure are of special interest in the advertising strategies of the real estate firms (Gili Busquet 2004; Hermann and Haddad 2005). Real estate companies'

TABLE 1 Sources of data.

Data	Source	Year	
Building permits for new residential construction	Municipal archives	2000–2010	
Population figures and housing census	The national census of population and housing	2002, 2012	
Commercial establishments and commercial units	Phone directories for 2010–2011 and municipal patents for commercial units in 2011	2010–2011	

activities are greatly influencing world heritage; however, this has not been analyzed from the perspective of sustainable urban development. The present article is an attempt to help close this research gap.

An additional issue that research focuses on is the objective to protect the UNESCO World Heritage Site of the port of Valparaíso, which could trigger conflicts of interest between the real estate sector and the defenders of the historic cityscape. In this context, we observe gentrification, which results in a certain upgrading and revitalization of urban life but is not always compatible with preserving the traditional image of the city (Moreno and Jurado 2009). This historic image is also threatened by urban decay, termed "tugurization" in Chile (from the Peruvian *tugurio*, or hovel; see Contreras 2010; Borsdorf and Hidalgo 2012).

The present article investigates the real estate on offer in 2010 in terms of advertising, number of properties, location, and price and relates it to the commercial infrastructure. It aims to contribute to the debate about sustainable urban development in an attractive location between the sea and the mountains. Urban sustainability is defined as environmentally friendly, socially coherent, and economically strengthening development. It includes the search for socially just and inspirational measures, such as reducing social exclusion and strengthening participation.

Methodology

The study is based on an analysis of real estate offered on the Internet (finished apartments and houses for sale, as well as unfinished projects already advertised). The captured data were entered into a database that included geographic coordinates, address, municipality, type of real estate (apartment or house), vendor, name of the project, floor space in square meters, number of stories, number of residential units, number of rooms, and value of the unit (measured in the Chilean ratable value, ie *unidad de fomento* [CLF, formerly UF] 1 = US\$ 44 or $\notin 36$). The data were verified in situ and amended as necessary when the Internet trawl did not catch all development projects. The database was then compared to the municipal cadastre entries and again amended as necessary. To allow time-slicing, we then added the advertisements in the leading daily newspaper, *El Mercurio de Valparaíso*, from 1992, 1995, 2000, 2005, and 2009 (Anonymous, 1992–2009). Commercial units are retail, restaurants, and service units. Table 1 gives an overview of the statistical data used for this analysis.

The analysis was performed with descriptive statistics based on a study of primary sources, such as the national census of population and housing, updated in 2012; building permits for new residential construction; and official trade data for the country—municipal, regional, and national—from the internal revenue service.

Study area

The municipalities studied are located in the metropolitan region of Valparaíso–Viña del Mar (population: 1,759,167) and include all coastal towns, Valparaíso (population: 272,543), Viña del Mar (population: 291,602), and Concón (population: 56,594; all figures are the most recent available data from 2010). The highest average monthly household income, \in 1448 (US\$ 1882), was found in the municipality of Concón, followed by Viña del Mar at \in 900 (US\$ 1170) and Valparaíso at \in 899 (US\$ 1168). On average, dwelling units were inhabited by 3.5 (Concón), 3.6 (Viña del Mar), and 3.7 (Valparaíso) people.

Greater Valparaíso consists of 5 municipalities: the coastal municipalities of Valparaíso, Viña del Mar, and Concón and the municipalities of Quilpué and Villa Alemana, which are located inland. According to the 2012 census, the 5 municipalities have a total population of 934,859. The main study area for this article was the coastal towns, which reflect the difference between mountain and sea and are relevant to understanding the attractions that real estate investment projects exploit in these places, taking advantage of the natural physical attractions of the coastal landscape.

The attractions of these municipalities include their favorable location; the picturesque cityscape of Valparaíso, with its deep sea and fishing ports, funiculars, sea view platforms, museums, and attractive higher quarters; the elegant atmosphere of Viña del Mar, with its casino, the annual music festival and theatre, luxurious

Municipality	New construction of commercial buildings, total floor space (m ² , 2008)	New construction of commercial buildings, total floor space (m ² , 2009)	New construction of residential buildings, total no. of units (2008)	New construction of residential buildings, total no. of units (2009)
Concón	1718	19,954	572	611
Valparaíso	44,375	37,020	2235	1454
Viña del Mar	13,547	8533	2804	2270
Total	59,640	65,507	5611	4335

TABLE 2 New construction in the municipalities of Concón, Valparaíso, and Viña del Mar, 2008–2010.

Source: INE, 2011, and MINVU, 2006.

beaches, botanical gardens, and good choice of restaurants; and finally the traditional seafood restaurants of Concón and its Grand Hotel. In Concón there are magnificent dunes on a higher terrace (Santuario de la Naturaleza Campo Dunar de la Punta de Concón, see Elórtegui 2005), perfect for various leisure activities and merging at the edge with hilly woodland. Sports enthusiasts enjoy the horse-racing grounds in Valparaíso, numerous tennis courts, and an 18-hole golf course. The coast offers ideal conditions for surfers, windsurfers, and yachtspeople. The beautiful surf entices swimmers even at low water temperatures.

The municipalities in this study are located on the ocean-facing slopes of the coastal cordillera, which offers much local color in the form of *huasos* (Chilean cowboys) rodeos, festivals and other rural festivities, and especially many typical rural inns. La Campana National Park, which is also a UNESCO Biosphere Reserve, provides a well-kept network of walking trails for hikers (Elórtegui and Moreira 2002). Guided walks to the peak at 1828 m are also on offer. The park is surrounded by daytrip destinations with excellent infrastructure that have already become the targets of some amenity migration (Borsdorf and Hidalgo 2009).

The climate is pleasantly temperate and—typically for the maritime location—well balanced throughout the year. Sea breezes and land winds provide ventilation. Summer daytime highs average 20°C, falling in winter no lower than 15°C. At night, throughout the year, temperatures drop to 5°C, which is much appreciated by the local population. The average annual precipitation of 462 mm falls between May and October; all other months remain dry. The 25 coastal resorts are within easy reach and stretch over 130 km toward the south.

The density of commercial activities is highest in Valparaíso and lowest in Concón. This trend continued through 2008–2009, with Concón benefiting most from the newly constructed commercial infrastructure. New residential construction was heaviest in Viña del Mar (Table 2). Nevertheless, it is doubtful whether declaration of the core districts of Valparaíso as a UNESCO World Heritage Site fulfills the objectives of sustainable urban development. This is analyzed later.

Results

Building permits

Between 2001 and 2010, a total of 1939 building permits were granted in the study area. Figure 1 shows their distribution across the three municipalities: 58.2% went to Viña del Mar, 35.3% went to Valparaíso, and only 3.5% went to Concón. The number of building permits correlates positively with the average price (Table 3): the more expensive the residential units, the greater the demand. This suggests an improvement in the quality of the residences on offer, particularly in Viña del Mar.

Location of new developments

Most new residential units are being constructed in Viña del Mar. In 2009 a total of 2270 apartments from 21 building projects were put on the market. In 2010 the number of projects in this municipality rose to 41, while 29 projects were put on the real estate market in Valparaíso and 20 projects were listed in Concón. Most residential construction in 2009–2010 took the form of high-rise apartment buildings (85.6%), erected as vertical condominiums (vertical gated communities). In only 13 projects (14.4%), bungalows were constructed in condominiums (horizontal gated communities). Closed

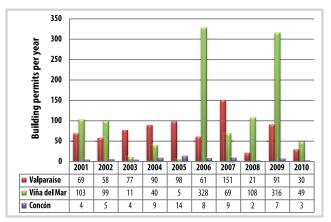


FIGURE 1 Building permits in the studied municipalities from 2001–2010.

	Changes in price by CLF ratable value (%)				
Municipality	1992–1995	1995–2000	2000–2005	2005–2009	1992–2009
Concón	1.00	0.00	1.00	0.09	0.52
Valparaíso	17.20	-12.74	-13.76	11.00	0.42
Viña del Mar	2.11	2.18	1.98	2.35	2.15

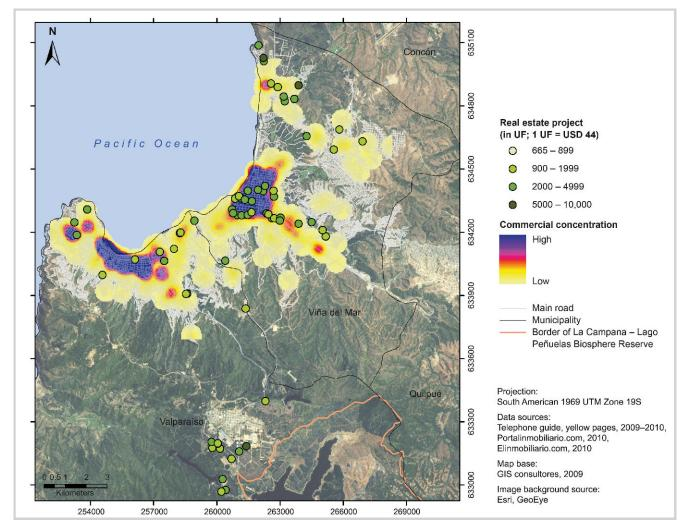
TABLE 3 Variations in price, expressed as ratable value (CLF), for newly constructed residential units in the municipalities of Concón, Viña del Mar, and Valparaíso, 1992–2009.

Source: Portalinmobiliario.com, 2009.

bungalow quarters in Concón fetched prices of CLF 4000–6000 (US\$ 176,000–264,000), and apartments, depending on size, were priced between CLF 1100 (US\$ 48,400) and CLF 8300 (US\$ 365,200). In Valparaíso, the units were noticeably cheaper, with bungalows available from CLF 1326 (US\$ 58,334) to CLF 4122 (US\$ 181,368) and apartments available

from CLF 667 (US\$ 29,348) to CLF 4479 (US\$ 197,076). Apartments in Viña del Mar fetched top prices of up to CLF 20,500 (US\$ 902,000). In the only horizontal gated community built during that time, the maximum price was CLF 4479 (US\$ 197,076). Aspects of location determine pricing. Sea views fetch the highest prices.

FIGURE 2 Location and price levels of residential building projects and density of retail and service provision in 201; UF = CLF. (Design by the authors)



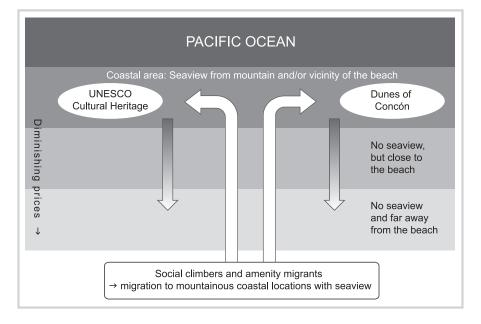


FIGURE 3 Demand for land, price levels, and amenities of building zones in the Valparaíso–Viña del Mar coastal area. (Design by the authors)

The processes that resulted in the formation of the continuous urban seafront of greater Valparaíso are related to the expansion of the port city of Valparaíso and to the consolidation of its main roads, both to Santiago and to the coastal settlements and the Aconcagua Valley (Salinas 1967).

Valparaíso has been economically significant as the second most important port and service center in Chile since the 1820s, when it exceeded 20,000 inhabitants. The annexation of Viña del Mar came with the location of certain industries in the last decade of the 19th century and with the emergence of early coastal resorts (Cáceres and Sabatini 2003). The physical link is the Concón road that joins it with Viña del Mar, first constructed in the 1920s and upgraded in 1930 (Sumonte 1994). With a predominantly residential function associated with the consolidation of the resort and leisure activities, Concón is a destination for the population of Santiago and its surrounding areas.

The process described gave rise to a bipolar city with high- and middle-income residential quarters mainly in flat areas of Viña del Mar, as well as on the lower coastal terraces in Reñaca. High-rise buildings were constructed in the same space beginning in the 1950s as main or second homes for migrants from Santiago. This also occurred in some sectors of Concón near the coastline and in Valparaíso in the last decade, where the hills near the lower flat coastal terrace have been built up with high rises.

Valparaíso's urban development has changed as a result of its status as a UNESCO World Heritage Site. Restrictive regulations for new buildings applying for construction permits in the heritage area have triggered a movement to other areas of the district.

In the municipality of Viña del Mar, building plots with a sea view are becoming scarce despite high-rise building activity. The real estate firms try to make up for this deficit with proximity to retail and service centers. Increasingly, however, projects are initiated in the middle of the coastal cordillera. An entire new town is being built in Curauma, on Valparaíso territory—so far without retail outlets or services (Borsdorf and Hidalgo 2008b). Figure 2 shows the location of the residential projects from 2010 in

TABLE 4 Changes in population in the municipalities of Valparaíso, Viña del Mar, and Concón, 2002–2012.

Municipality	2002	2012	% VAR
Valparaíso	282,840	294,848	4.07
Concón	18,872	37,765	50.03
Viña del Mar	285,454	331,399	13.86
Total	587,166	664,012	11.57

Source: INE, 2011.

%VAR, percentage change.

	Total			Unoccupied		
Municipality	2002	2012	%VAR	2002	2012	%VAR
Valparaíso	81,190	107,111	31.93	4,512	14,126	213.08
Concón	11,571	16,548	43.01	2,371	5,087	114.55
Viña del Mar	99,622	132,969	33.47	11,771	22,007	86.96
Total	192,383	256,628	33.39	18,654	41,220	120.97

TABLE 5 Change in total number of dwelling units and unoccupied units in the municipalities of Valparaíso, Viña del Mar, and Concón, 2002–2012.

Source: INE, 2011.

%VAR, percentage change.

relation to the density of retail outlets and services on offer. Geographic information system (GIS) data were not available for Concón, so it could not be included in the GIS part of the study. The nearby La Campana Biosphere Reserve starts just north of the area of the map. A part of Peñuelas National Park (also part of the La Campana Biosphere Reserve) can be seen on the southern part of the map (see Figure 1).

As plots near the coast become ever scarcer, real estate companies are increasingly developing alternative locations that are readily accepted by customers. Innercity restoration in Valparaíso has virtually no benefits from these developments. Instead, even in poorer districts, plots with a sea view are being razed and built up with high-rise apartment blocks. This must be seen in connection with the deepening fragmentation of urban development typical for Latin American and Chilean cities (Borsdorf and Hidalgo 2008a). "Islands of the rich" subsequently merge into a "sea of the rich." An even stronger trend is that of building in attractive valleys and on the slopes of the coastal cordillera. This includes plots far from any services, which offer good air and the enjoyment of an attractive landscape (Figure 3).

Housing market

The housing market in the seafront municipalities of greater Valparaíso is segmented by type of housing and buyers. Tables 4 and 5 show there has been a significant increase in housing units between 2002 and 2012 and a proportionally smaller increase in the population. However, although Chile is still a distant reality from the perspective of developed countries, there are early signs of these residential units being bought up by people from other countries. In the past 5 years, residence permits for seniors have increased by 36%, and permits for temporary senior residences have increased by 68%. These are usually elderly people who sell their property and come to settle in Chile so as not to die in a nursing home. They come to live in a place with great weather and lower costs than Miami and the Spanish Mediterranean coast and to enjoy a good quality of life and a different cultural environment (Portalinmobiliario.com 2011).

In addition, Chileans living in Argentina, the United States, Spain, Venezuela, and Sweden, as well as nationals

of these countries, have listed Internet sites to acquire properties for a second home. On a smaller scale, people from other countries, such as Tahiti, Croatia, Russia, Japan, Brazil, Mexico, Costa Rica, Ecuador, and Germany, have accessed such sites. Foreigners list 3 major motives for wanting to move to Chile from their home country: they want to work there, they want to spend holidays there, or they see it as a good location for investment in property (Portalinmobiliario 2009).

Aspects of sustainability

Urban development in the Valparaíso–Viña del Mar conurbation cannot be seen as sustainable. Some new tall buildings have been constructed in the sensitive environment of the Concón dunes and have heavy impacts on the ecosystem (Elórtegui 2005). Social segregation is being accelerated, and social coherence is endangered. Urban development is driven by private real estate corporations and is not controlled by the municipality, as a result of the Chilean neoliberal climate in which the influence of the public authorities is diminished. Favorable locations are bought by these corporations, while local people can barely afford the purchase of lots or apartments. The municipalities should accordingly make some efforts to again gain control of urban development.

Conclusion

Recent building activity has mainly benefited the elegant sea resort of Viña del Mar, with its large coastal platform and the gentle slopes that include many sea view locations. In terms of population, this municipality is now the leading metropolitan region; it overtook Valparaíso in the 2002 census for the first time.

Concón, by far the smallest municipality, includes only a small coastal platform. The steep slopes offer no feasible building plots; potential building plots for new projects are restricted to the high terrace and the hinterland. Even so, increased new development is taking place here in the coastal cordillera. Some impressive modern high-rise buildings directly at the incline toward the sea are fetching premium prices. At the same time, new locations farther inland are attracting ever more new inhabitants, even though the sea and the retail centers can only be reached by car. Valparaíso has not made the most of options to renovate its city center in the wake of its designation as a UNESCO World Heritage Site. Early signs of inner-city revival through gentrification can be observed, but it is here that fragmented urban development is most noticeable in the cityscape. This is partly because of the large proportion of low-income households in this city, whereas the populations of Viña del Mar and Concón are almost exclusively middle- and higher-income families, which inhibits fragmentation. Mountains and the sea are the key attractions for people to move to this area. Clear air, a pleasant climate, and abundant leisure options, plus the high social prestige of the metropolitan region, further increase the popularity of the area. The coastal cordillera is becoming increasingly popular, partly because building plots with a sea view have become scarce but also because the Chileans increasingly appreciate mountain settings. However, the ongoing housing development does not correspond to the objectives of urban sustainable development.

ACKNOWLEDGMENTS

The authors thank Fondecyt for funding this project (No. 1095222), "The transformation of central place: commercial restructuring and residential gentrification. The case of Santiago, Valparaiso and Viña del Mar" and

REFERENCES

[Anonymous]. 1992–2009. Avisos económicos [In Spanish]. El Mercurio de Valparaíso. Publicación periódica de la ciudad de Valparaíso.

Borsdorf A, Hidalgo R. 2008a. New dimensions of social exclusion in Latin America: From gated communities to gated cities. The example of Santiago de Chile. *Land Use Policy* 25(2):153–160.

Borsdorf A, Hidalgo R. 2008b. Open port–closed residential quarters? Urban structural transformation in the metropolitan area of Valparaíso, Chile. *Erdkunde* 61(1):1–13.

Borsdorf A, Hidalgo R. 2009. Searching for fresh air, tranquility and rural culture in the mountains: A new lifestyle for Chileans? *Die ERDE* 140(3):275–292.

Borsdorf A, Hidalgo R. 2012. Revitalization and tugurization in the historical centre of Santiago de Chile. Journal Cities 31:96–104.

Cáceres G, Sabatini F. 2003. Para entender la urbanización del litoral: El balneario en la conformación del Gran Valparaíso (siglos XIX y XX) [in Spanish]. *ARQ* 55:50–52.

Contreras Y. 2010. Santiago centro: ¿puede convivir un espacio residencial central con el locus de especulación inmobiliaria? [In Spanish]. *In: XI Coloquio Internacional de Geocrítica, Buenos Aires*. http://eventos.filo.uba.ar/index.php/geocritica/2010/paper/view/381; accessed 20 August 2011.

Elórtegui FS, editor. 2005. Las Dunas de Concón: Es Desafía de los Espacios Silvestres Urbanos [In Spanish]. Santiago, Chile: La Era.

Elórtegui FS, Moreira MA. 2002. Parque Nacional La Campana: Orígen de una Reserva de la Biosfera en Chile Central [In Spanish]. Santiago, Chile: La Era. Forniga N. 2005. Nuevos productos y agentes en el mercado inmobiliario [In Spanish]. Scripta Nova: Revista Electrónica de Geografía y Ciencias Sociales IX(194):2. http://www.ub.edu/geocrit/sn/sn-194-02.htm; accessed 20 August 2011.

Gili Busquet R. 2004. Análisis del Mercado inmobiliario urbano-residencial de Serena-Coquimbo: El caso de Las Compañías [In Spanish]. *Revista INVI* 19(49): 1–10. http://www.revistas.uchile.cl/index.php/INVI/article/viewFile/8695/ 8497; accessed 20 August 2011.

Hermann B, Haddad E. 2005. Mercado imobiliário e amenidades urbanas: A view through the window [In Spanish]. Estudos Econômicos 35:2. http://www.

(1120223), "Real estate and second homes: the city without limits in the towns of the coast on Valparaíso Region (1992–2012)".

scielo.br/scielo.php?script=sci_arttextandpid=S0101-41612005000200001; accessed 20 August 2011.

Hidalgo R. 2010. Los centros históricos y el desarrollo inmobiliario: Las contradicciones de un negocio exitoso en Santiago de Chile [In Spanish]. *In: XI Coloquio Internacional de Geocrítica Buenos Aires*. http://eventos.filo.uba.ar/ index.php/geocritica/2010/paper/view/541; accessed 20 August 2012. INE [Instituto Nacional de Estadísticas]. 2011. Censos de Población 2002, 2011 [In Spanish]. Santiago, Chile: INE. http://www.ine.cl; accessed 24

August 2012. **MINVU [Ministerio de Vivienda y Urbanismo].** 2006. Encuesta CASEN [In Spanish]. Santiago, Chile: MINVU.

Moreno PA, Jurado G. 2009. Estudio Inmobiliario de una Promoción de Viviendas de Alto Standing, Situado en la Calle General Mitre no. 52 y José de Agullo no. 15, Barcelona [In Spanish]. Barcelona, Spain: EPSEB.

Portalinmobiliario.com. 2009. Buscar una Vivienda Desde Lejos [In Spanish]. Santiago, Chile: Portalinmobiliario.com. http://www.portalinmobiliario.com/ diario/noticia.asp?NoticiaID=11348; accessed 24 April 2013.

Portalinmobiliario.com. 2011. Los Años Dorados y el Mercado Inmobiliario [In Spanish]. Santiago, Chile: Diario Inmobiliario. http://www.portalinmobiliario. com/diario/noticia.asp?NoticiaID=16018; accessed 24 April 2013. **Salinas R.** 1967. Condiciones naturales y humanas en la formación del área del área metropolitana de Valparaíso [In Spanish]. *Revista Geográfica de Valparaíso* 1:1–29.

Siqueira Bueno BP. 2005. Tecido urbano e mercado imobiliário em São Paulo: Metodologia de estudo com base na décima urbana de 1809 [In Spanish]. *Anais do Museu Paulista: História e Cultura Material* 13:1. http://www.scielo. br/scielo.php?pid=S0101-47142005000100003andscript=sci_arttext; accessed 20 August 2012.

Sumonte 0. 1994. *Descubriendo Concón* [In Spanish]. Valparaíso, Chile: Ediciones Universitarias de la Universidad Católica de Valparaíso.

Turistel. 2008. *Guías y Rutas* [In Spanish]. Santiago, Chile: Turiscom. *Yáñez G, Rehner J, Figueroa 0.* 2010. Redes empresariales e informales en el mercado inmobiliario de Santiago de Chile [In Spanish]. *In: XI Coloquio Internacional de Geocrítica, Buenos Aires 2010.* http://www.filo.uba.ar/ contenidos/investigacion/institutos/geo/geocritica2010/699.htm; accessed 20 August 2012.