

Bumble Bee Fauna of Palouse Prairie: Survey of Native Bee Pollinators in a Fragmented Ecosystem

Authors: Hatten, T. D., Looney, C., Strange, J. P., and Bosque-Pérez, N. A.

Source: Journal of Insect Science, 13(26): 1-19

Published By: Entomological Society of America

URL: https://doi.org/10.1673/031.013.2601

The BioOne Digital Library (<u>https://bioone.org/</u>) provides worldwide distribution for more than 580 journals and eBooks from BioOne's community of over 150 nonprofit societies, research institutions, and university presses in the biological, ecological, and environmental sciences. The BioOne Digital Library encompasses the flagship aggregation BioOne Complete (<u>https://bioone.org/subscribe</u>), the BioOne Complete Archive (<u>https://bioone.org/archive</u>), and the BioOne eBooks program offerings ESA eBook Collection (<u>https://bioone.org/esa-ebooks</u>) and CSIRO Publishing BioSelect Collection (<u>https://bioone.org/csiro-ebooks</u>).

Your use of this PDF, the BioOne Digital Library, and all posted and associated content indicates your acceptance of BioOne's Terms of Use, available at <u>www.bioone.org/terms-of-use</u>.

Usage of BioOne Digital Library content is strictly limited to personal, educational, and non-commercial use. Commercial inquiries or rights and permissions requests should be directed to the individual publisher as copyright holder.

BioOne is an innovative nonprofit that sees sustainable scholarly publishing as an inherently collaborative enterprise connecting authors, nonprofit publishers, academic institutions, research libraries, and research funders in the common goal of maximizing access to critical research.



Bumble bee fauna of Palouse Prairie: Survey of native bee pollinators in a fragmented ecosystem

T. D. Hatten^{1a*}, C. Looney^{2b}, J. P. Strange^{3c}, N. A. Bosque-Pérez⁴

Invertebrate Ecology Inc., 121 W. Sweet Ave, Moscow, ID 83843

² Washington State Department of Agriculture, 1111 Washington St. SE, Olympia, WA 98504-2560

³USDA-ARS, Pollinating Insect Research Unit, 255 BNR, Utah State University, Logan, UT 84322-5310

⁴ University of Idaho, Department of Plant, Soil, and Entomological Sciences, P.O. Box 442339, Moscow, ID 83844-2339

Abstract

Bumble bees, *Bombus* Latreille (Hymenoptera: Apidae:), are dominant pollinators in the northern hemisphere, providing important pollination services for commercial crops and innumerable wild plants. Nationwide declines in several bumble bee species and habitat losses in multiple ecosystems have raised concerns about conservation of this important group. In many regions, such as the Palouse Prairie, relatively little is known about bumble bee communities, despite their critical ecosystem functions. Pitfall trap surveys for ground beetles in Palouse prairie remnants conducted in 2002–2003 contained considerable by-catch of bumble bees. The effects of landscape context, remnant features, year, and season on bumble bee community composition were examined. Additionally, bees captured in 2002-2003 were compared with historic records for the region to assess changes in the presence of individual species. Ten species of bumble bee were captured, representing the majority of the species historically known from the region. Few detectable differences in bumble bee abundances were found among remnants. Community composition differed appreciably, however, based on season, landscape context, and elevation, resulting in different bee assemblages between western, low-lying remnants and eastern, higherelevation remnants. The results suggest that conservation of the still species-rich bumble bee fauna should take into account variability among prairie remnants, and further work is required to adequately explain bumble bee habitat associations on the Palouse.

Keywords: Apidae, Bombus, diversity, grasslands, habitat fragmentation, Idaho, landscape context, pitfall traps, remnants, Washington
 Correspondence: a timhatten@invertebrateecology.com, b clooney@agr.wa.gov, c james.strange@ars.usda.gov, d nbosque@uidaho.edu, *Corresponding author
 Editor: Robert Jetton was editor of this paper.
 Received: 11 March 2012 Accepted: 28 January 2013
 Copyright : This is an open access paper. We use the Creative Commons Attribution 3.0 license that permits unrestricted use, provided that the paper is properly attributed.
 ISSN: 1536-2442 | Vol. 13, Number 26
 Cite this paper as:

 Hatten TD, Looney C, Strange JP, Bosque-Pérez NA. 2013. Bumble bee fauna of Palouse Prairie: Survey of native bee pollinators in a fragmented ecosystem. Journal of Insect Science 13:26. Available online: http://www.insectscience.org/13.26

Journal of Insect Science | http://www.insectscience.org

Introduction

Arable grasslands have been disproportionately converted to intensive agriculture worldwide, and grassland ecosystems are critically threatened throughout the northern hemisphere (Noss et al. 1995; Tscharntke et al. 2002). Prairie habitat loss in North America has exceeded 95% in the tall-grass prairies of the central plains, and 63% in the mixedgrass prairies east of the Rocky Mountains (Samson and Knopf 1994; Robertson et al. 1997; Smith 1998). The lesser-known bunchgrass meadow steppe of the Palouse region in eastern Washington and northwestern Idaho, the Palouse Prairie, has been similarly impacted. Most of the prairie on the Palouse was converted to agriculture during the last century, taking advantage of the fertile soils and mild climate to develop a thriving farm economy. Estimates of native grassland loss on the Palouse range from 94% (Black et al. 1998) to greater than 99.9% (Tisdale 1961; Noss et al. 1995). Irrespective of the actual amount lost, remnant prairie, hereafter referred to as "remnants," occurs as isolated and relatively small patches (0.25 hectares to 20 hectares is most typical) spread throughout the agricultural landscape (Looney and Eigenbrode 2012). Although conversion of grasslands to new farms has largely ceased, these remnants may face new threats from expanding nonagricultural development, ranging from exurban housing (Nielsen-Pincus et al. 2010) to wind-power turbines, continuous threats from invasive weeds (Lichthardt and Moseley 1997; Weddell and Lichthardt 1998), and more generally, the biological and social challenges typical of fragmented ecosystems (Donovan et al. 2009).

Despite their small size and isolation, Palouse prairie remnants support a diverse native flora

of over 350 plant species (Lichthardt and Moseley 1997; Hanson et al. 2008), some of which are listed as globally imperiled or federally threatened (Lichthardt and Moseley 1997; Weddell and Lichthardt 1998). Though limited, studies indicate that rich invertebrate communities also persist in this resilient ecosystem (Hatten et al. 2006; Looney et al. 2009; Pocewicz et al. 2009; Sánchez de-León and Johnson-Maynard 2009; Looney and Eigenbrode 2011). Although the Palouse faunae remain poorly known, conserving invertebrates and their ecological functions and services is essential for sustaining the health of remnant habitats (Samways 2005). Insects have numerous functions in ecosystem processes, as part of natural predator/prev relationships, as decomposers or detritivores, and critically as pollinators.

Bees are the most ubiquitous and diverse insect pollinators, and bumble bees, Bombus Latreille (Hymenoptera: Apoidea), are the most species rich and abundant group of social bees native to temperate North America (Kearns and Thomson 2001). Bumble bees have structural and behavioral adaptations for pollen collection and transport, and forage on pollen to feed developing larvae (Michener 2007). Unlike many solitary bees, bumble bees forage throughout the season, pollinating a diverse flora. Native bees provide lucrative pollination services for production agriculture. potentially totaling over \$3 billion per year in the USA alone (Losev and Vaughn 2006), and their pollination of non-cultivated plants is of inestimable value. Bees play a critical role in plant conservation, thus local or regional exbees tinctions of can impact plant communities (Biesmeijer et al. 2006; Vamosi et al. 2006).

Despite the importance of bumble bees to native plant communities and agriculture,

several North American species are in decline (Cane and Tepedino 2001; Colla and Packer 2008; Grixti et al. 2009; Cameron et al. 2011). Habitat loss and fragmentation contribute significantly to such declines, as do pesticide use and exposure to novel pathogens (Goulson et al. 2008; Cameron et al. 2011). Significant changes in bumble bee community composition and loss of genetic diversity have occurred in Illinois, as tall grass prairie was lost to agriculture (Grixti et al. 2009; Lozier and Cameron 2009). Bumble bee communities associated with small, isolated habitat remnants such as those found across the Palouse Prairie may be at similar risk, yet little is known about the bumble bee community in this habitat. Bee communities of remnant habitats are influenced by numerous factors, including the composition and quality of the surrounding landscape (i.e., the matrix) (Steffan-Dewenter and Tscharntke 1999; Steffan-Dewenter et al. 2002; Hines and Hendrix 2005; Hendrix et al. 2010). Bumble bees can travel up to 1.2 km (Knight et al. 2005) and routinely fly 450 m to 750 m between nest sites and floral patches (Walther-Hellwig and Frankl 2000). Hence, while floral diversity within habitats can be a strong predictor of bumble bee diversity, so too can density and diversity of floral resources in adjoining matrix habitats (Steffan-Dewenter et al. 2002; Hines and Hendrix 2005).

This study assessed the abundance, diversity, phenology, and distribution of bumble bees of remnant Palouse prairie, and compared species collected in this study with historical records from the region. Effects of landscape context, remnant features, year, and season on bumble bee community composition were examined. The recent data derive from pitfall traps employed in 2002–2003 to sample ground-dwelling invertebrates (Hatten et al. 2006) that also captured numerous bee species. Although not the focus of the initial study, the large number of bumble bees captured in these traps provides baseline data for future community-level studies on the Palouse, where virtually no work on pollinator communities has been previously conducted.

Methods and Materials

Study sites

The Palouse bioregion extends over an 800,000-hectare region in eastern Washington and northwestern Idaho. It is characterized by hilly terrain of wind-blown loess overlaying 17-million-year-old basalt (Orr and Orr 2002). Buttes and hills comprised of more ancient metamorphic rock rise above the loess hills throughout the eastern Palouse, with soils that are typically thinner and rockier than the surrounding landscape (Donaldson 1980; Barker 1981; Orr and Orr 2002). The region receives over 430 mm of precipitation annually, and supports native meadow-steppe vegetation interspersed with patchy forest and shrub stands (Daubenmire 1970). Prairie remnants are numerous yet small, and are typically nestled on steep slopes surrounded by agriculture, or on the thin, unproductive soils of buttes and

Table I. Cha	Table I. Characteristics of Palouse prairie remnants sampled in Latah County, ID and Whitman County, WA, 2002 and 2003.								
State	Remnant	Location	Elevation (m)	Size (ha)	Aspect	Geology	Predominant soil		
Idaho	Paradise Ridge	46 40.31' N,	1051	157.9	South, East,	Metamorphic	Schumacher Variant		
Idallo		116 58.84' W	1051		West	Ridge	loam		
Idaho	Tomer Butte	46 42.56' N,	993	11.21	West	Metamorphic	Schumacher Variant		
Idallo		116 55.84' W	995		WESL	Butte	loam		
Washington	Smoot Hill	46 49.15' N,	886	15.3	Northwest	Metamorphic	Tekoa gravelly silt		
washington		117 14.33' W				Butte	loam, Palouse silt loam		
Washington	Kramer Prairie	46 35.15' N,	9/1	11.77	Southwest,	Loess hills	Palouse-Thatuna silt		
washington		117 12.83' W	861	11.66	Northeast	Loess mins	loam		
Washington	Boss Creat	46 49.53' N,	726	3.21	Southwest	Loess hills	Tucannon silt loam		
washington	Rose Creek	117 12.49' W	720	5.21	Southwest	Loess mins	Tucannon silt loam		

Journal of Insect Science | http://www.insectscience.org

Hatten et al.

Journal of Insect Science: Vol. 13 | Article 26

Table	Table 2. Sample collection dates, divided into early-, mid- and late-season sampling periods.											
Year						Late Season						
2002	-	-	-	27 June	11/12 July	25/26 July	8/9 Aug	21/22 Aug	5/6 Sept	19 Sept		
2003	23 May	6/7 June	23/24 June	-	7/8/9 July	23 July	-	28 Aug	-	-		

ridges (Looney and Eigenbrode 2012).

Five prairie remnants were sampled during the summers of 2002 and 2003; Paradise Ridge and Tomer Butte in Latah County, Idaho, and Smoot Hill Preserve, Kramer Prairie Natural Area, and Rose Creek Preserve in Whitman County, Washington (Figure 1). These remnants differ in elevation by up to 300 m and range in size from 2.0 to 157 hectares (Table 1), but all contain a rich prairie flora with a strong bunchgrass component. The three highest remnants are found on buttes and ridges with relatively thin soils, while the two lowest are situated on loess hills (Donaldson 1980; Barker 1981).

Sampling

Pitfall traps were installed along two transects within each remnant. Traps were constructed from 266 mL plastic cups with a white interior. Cup dimensions were 70 mm top diameter, 45 mm bottom diameter, and 95 mm depth. Traps were partially filled with propylene glycol and left open for seven days for a sampling period. There were seven one-week trapping periods in 2002 and six one-week trapping periods in 2003 (Table 2). There were minor differences in the configuration of trap transects between years. During 2002, each remnant had 18 traps arrayed as five trap pairs along one transect and four trap pairs along a second transect, while during 2003 each remnant had 16 traps arranged as four trap pairs on each of two transects. During both years, transects were positioned perpendicular to each other at Paradise Ridge, Tomer Butte, and Smoot Hill, and parallel to each other at Rose Creek and Kramer Prairie. Trap pairs were spaced every 50 m on a transect,

with individual traps randomly located on either side of the transect.

Bumble bees were removed from traps and stored in ethanol until they were pin-mounted and labeled. The bees were identified to species, and the number of males, queens, and workers were determined at the USDA-ARS Pollinating Insect Research Unit in Logan, Utah. Voucher specimens are deposited in the USDA-ARS National Pollinating Insect Collection in Logan, Utah, Invertebrate Ecology's synoptic collection in Moscow, Idaho, the Washington State Department of Agriculture Collection in Olympia, Washington, and the W. F. Barr Insect Museum at the University of Idaho, Moscow, Idaho.

Historical vs. current species records

The historical bee community was determined by searching the National Pollinating Insect Database (National Pollinating Insect Database 2011) for specimen records from Latah or Whitman Counties dated earlier than 2001. Only species with a minimum of 10 records in the database were used for the comparison, resulting in a total of 15 bumble bee species. In all, 2,408 historical specimen records were pooled to provide an indication of the bumble bee fauna that resided in the region prior to 2001. Current species composition was based only on bees collected during the 2002–2003 study period.

Mean abundance comparison

Mean abundance was calculated as the average number of bees per trap per remnant. Since remnants were sampled on two unique dates during the early summer of 2003, multiple sampling dates during the midsummer of

Radius	Remnant	Agriculture	Forest	Introduced perennial grasslands	Prairie	Other cover types
	Kramer	0.8	0	0.05	0.15	0
	Paradise	0.04	0	0.37	0.59	0
500 m	Smoot	0.07	0.01	0.64	0.28	0
	Rose	0.38	0.09	0.28	0.23	0.02
	Tomer	0.05	0.41	0.33	0.21	0
	Kramer	0.83	0	0.1	0.05	0.02
	Paradise	0.26	0.04	0.33	0.36	0.07
1000 m	Smoot	0.31	0.04	0.54	0.11	0
	Rose	0.48	0.09	0.29	0.11	0.03
	Tomer	0.33	0.2	0.38	0.08	0.01

Table 3. Proportion of different landscape covers within 500 m and 1000 m radii from sample remnants in the Palouse. "Other" cover types include houses, roads, rivers, etc.

2002 and 2003, and two unique dates during the late summer of 2002, data were organized into three distinct sampling periods: earlyseason, mid-season, and late-season (Table 2). Bumble bee abundance was compared between years using a mid-season-combined model, and compared within year using a dual-season-annual model. Both models employed a split-plot-in-time ANOVA (Proc GLM, SAS Institute 2001) to account for repeated sampling by remnant. Model terms in the mid-season-combined model were year, remnant and year*remnant, with the variable date (year*remnant) serving as the error term for Type III comparisons. In the dual-seasonannual model, model terms were season, date, season*date, with the variable date (season*remnant) serving as the error term for Type III comparisons. A Bonferroni adjustment was used for multiple comparison tests in both models (i.e., remnant vs. remnant within and between years or seasons) and reported *p*-values herein reflect adjusted statistics. Comparison of mean abundance by sampling date was not suitable due to insufficient degrees of freedom.

Diversity and ordination analysis

Rarefaction was used to standardize sample size by sampling season. For the 2002 data, rarefaction reduced sample size from 399 traps to 350 traps, or 70 traps per remnant in mid-season, and 177 traps to 165 traps, or 33 traps per remnant, in late-season. For 2003 data, rarefaction was not performed because sample size was equal among remnants and dates by season, except in Rose Creek during the mid-season. Sampling at Rose Creek was halted during the study due to competing research, and was not included in mid-season diversity analysis. The data were used to calculate species richness, community evenness, Shannon diversity index, and Simpson's index (Magurran 2004).

Rarefied count data by remnant and season were normalized by log transformation, combined into a dataset with the rarefied diversity data, and underlain with an environmental dataset containing nine landscape variables (Table 3, 6). Landscape data were derived from hand-digitizing aerial photographs for several land cover-types (e.g., agriculture, forest), and then extracting those data from nested 500 m and 1000 m diameter circles centered around each remnant (as in Steffan-Dewenter et al. 2002; see also Looney and Eigenbrode 2011). Soils data were taken from USDA soil surveys of Latah and Whitman Counties (Donaldson 1980; Barker 1981). Principal component analysis ordination was performed on the abundance/environmental data matrix using CANOCO 4.5 (ter Braak and Smilauer 2002). A species/diversity by

remnant by landscape triplot was constructed for each sampling season in CANODRAW 4.5 (ter Braak and Smilauer 2002). Linear relationships among the four diversity metrics and the nine landscape variables within season were further assessed via correlation analysis (PROC CORR; SAS 2001).

Results

A total of 1,192 bumble bee specimens representing 10 species were captured during the study. Fifteen species of Bombus have been recorded from Whitman and Latah counties; 67% of these were detected currently. The five missing species were B. flavifrons Cresson, B. melanopvgus Nylander, B. mixtus Cresson, B. occidentalis Greene, and B. vagans Smith. Of the detected species, 751 individuals comprised of nine species were captured in 2002, and 441 individuals comprised of ten species were captured in 2003 (Table 4). B. rufocinctus Cresson was the most abundant species captured, accounting for approximately 76% of total catch in both years. The next most abundant species, B. appositus Cresson, comprised only 8% of the total catch in both years. In contrast, B. californicus Smith and B. huntii Greene were the least abundant species captured, both accounting for < 1% of trap catches during the study.

Mean abundance by date could not be compared statistically, although densities clearly fluctuated by sample date. In 2002, capture rates peaked during the 8/9 August sample (Figure 2); only *B. bifarius* differed, with most captures made on the 21/22 August sample. In 2003, total *Bombus* catch rate peaked during the 7/8 June sample for most species. Exceptions were *B. nevadensis*, which was captured at a relatively constant yet low rate from early June and on, and *B. centralis*, which was most abundant in the 23/24 July sample. Seasonal **Table 4.** Total abundances of bumble bee species captured in 2002 and 2003 across prairie remnants andsampling seasons in Latah County, ID and WhitmanCounty, WA, and those species found historically in theregion but not during the study as indicated by an asterisks and zeros in both data columns.

os in both data c	.orunnis.	
Species	2002	2003
B. appositus	76	11
B. bifarius	20	9
B. californicus	1	2
B. centralis	19	22
B. fervidus	15	7
B. flavifrons*	0	0
B. griseocollis	9	4
B. huntii	0	6
B. insularis	16	24
B. melanopygus*	0	0
B. mixtus*	0	0
B. nevadensis	24	15
B. occidentalis*	0	0
B. rufocinctus	571	341
B. vagans*	0	0

dynamics were less apparent for rarer species (e.g., *B. huntii*) in both sample years.

The relative proportions of bumble bee castes changed markedly among sample dates, seasons, and years (Figure 2). Queens were numerically dominant during early-season of 2003 and late-season of 2002. Workers were predominantly captured during the mid-season of 2002, but largely absent in 2003. Males were captured throughout 2003, accounting for approximately 20% of the total catch by the end of the early-season, and for 30–80% during the mid-season (Figure 2).

ANOVA using the mid-season-combined model (Figure 3) revealed a significant year effect ($F_{19, 36} = 2.44$, p = 0.04) on the bumble bees, (t = 0.02) with LS log mean densities higher in 2002 (0.8) than in 2003 (0.17). No significant remnant or year by remnant effects were observed. No significant effect of sampling season, remnant, or season by remnant interaction effect was identified with the dual-season-annual model during 2002. No sampling season or remnant effect was identified during 2003, but a significant season by remnant interaction effect was detected ($F_{4, 18} = 3.05$, p = 0.04). Nevertheless, means compari-

son tests revealed no significant differences in bee density by remnant in 2003, and only marginally significant differences between Tomer Butte and Kramer Prairie (p > 0.07) and Tomer Butte and Smoot Hill (p > 0.07) during the 2003 early-season. The same analysis for *B. rufocinctus* alone indicated no significant season or season by remnant effects, while the effect of remnant was significant ($F_{4, 18} = 3.67$, p = 0.02). *B. rufocinctus* mean abundance was greater at Tomer Butte than Kramer Prairie, Rose Creek, and Smoot Hill (p = 0.03; p = 0.05; p = 0.05, respectively). No other remnant pairs differed significantly.

Species richness by remnant ranged from four to eight species during the early- and midseasons of 2002 and 2003, and three to five species during the late-season of 2002 (Table 5). Species richness tended to be higher at Smoot Hill and Tomer Butte, while community evenness, Shannon diversity index, and Simpson's index were higher for Kramer Prairie and Rose Creek. These metrics were intermediate in value for Paradise Ridge.

Sample variances of the bumble bee community were adequately explained by principal component analysis. The combined variance explained by Axis 1 and Axis 2 was 37.7% and 74.5% (mid-season 2002), 98.8% and 99.6% (late-season 2002), 64.0% and 83.9% (early-season 2003), and 44.7% and 76.2% (mid-season 2003). Species composition gradients differed only slightly among seasons, especially for mid-season comparisons (Figure 4A, D, respectively). Generally, B. rufocinctus, B. appositus, B. bifarius, B. insularis, and B. californicus were negatively correlated with Axis 1, as were Tomer Butte and Paradise Ridge. B. griseocollis, B. fervidus, and B. nevadensis were positively correlated with Axis 1, along with Kramer **Table 5.** Biodiversity metrics for bumble bees captured in fiveprairie remnants during two sampling seasons, 2002 and 2003.

 ^a Sampling dates for remnants are presented in Table 2.
 ^b Rarefaction was used to standardize 2002 traps to 70 traps and 33 traps over the mid- and late-season sampling periods, respectively. 2003 data were not rarefied, and Rose Creek was excluded from mid-season analysis because samples were not robust enough to justify rarefaction.

Year	Season ^a	Remnant	No. traps ^b	Richness	Simpson	Shannon	Evenness
2002	Mid	Kramer	70	7	2.1	1.4	0.7
2002	Mid	Paradise	70	6	1.5	0.8	0.4
2002	Mid	Rose	70	6	1.8	1.2	0.7
2002	Mid	Smoot	70	8	1.9	0.9	0.5
2002	Mid	Tomer	70	7	1.5	0.7	0.3
2002	Late	Kramer	33	4	2.7	1	0.7
2002	Late	Paradise	33	5	1.6	0.7	0.4
2002	Late	Rose	33	3	2.2	0.8	0.7
2002	Late	Smoot	33	3	1.7	0.8	0.7
2002	Late	Tomer	33	5	1.4	0.7	0.4
2003	Early	Kramer	48	5	3.8	1.5	0.9
2003	Early	Paradise	48	5	1.5	0.7	0.4
2003	Early	Rose	48	5	3.7	1.4	0.9
2003	Early	Smoot	48	4	2.8	1.2	0.8
2003	Early	Tomer	48	8	1.2	0.5	0.2
2003	Mid	Kramer	48	5	2.5	1.2	0.8
2003	Mid	Paradise	48	5	1.4	0.7	0.4
2003	Mid	Rose	24	NA	NA	NA	NA
2003	Mid	Smoot	48	6	2	1	0.5
2003	Mid	Tomer	48	5	1.3	0.5	0.3

 Table 6. Pearson coefficients from regression of ordination axes against landscape variables that were centered around each remnant at 500 and 1000 m radii for sampling seasons within year.

	2002				2003				
AXIS	Mid-season		Late-season		Early-season		Mid-season		
	AX1	AX2	AX1	AX2	AX1	AX2	AX1	AX2	
Elev	-0.6	-0.5	-0.9	0.03	-0.7	-0.53	-0.6	-0.6	
AG500	0.82	0.47	0.64	0.59	0.58	0.68	0.65	0.63	
FOR500	-0.4	0.24	-0.3	0.42	-0.58	0.4	-0.3	-0.3	
IPG500	-0.4	-0.7	-0.2	-0.9	-0.8	-0.78	-0.1	-0.7	
PRA500	-0.7	-0.3	-0.8	-0.5	-0.1	-0.76	-0.7	-0.1	
AG1000	0.84	0.42	0.62	0.64	-0.2	0.7	0.68	0.54	
FOR1000	-0.6	0.26	-0.3	0.24	0.51	0.29	-0.5	-0.2	
IPG1000	-0.4	-0.6	-0.2	-0.8	-0.8	-0.67	-0.2	-0.7	
PRA1000	-0.7	-0.2	-0.8	-0.4	-0.2	-0.69	-0.8	0	

Prairie, Smoot Hill, and Rose Creek. In some cases, similarities in bee catch among remnants resulted in intermediate species scores. The Shannon diversity index, Simpson's index, and community evenness were positively correlated with Axis 1 and 2 in all plots, except late-season 2002 (Figure 4B), when community evenness was weakly negatively correlated with Axis 2. In contrast, the species richness was negatively correlated with Axis 1 and positively correlated with Axis 2 in lateseason 2002 and early-season 2003, and negatively correlated with Axis 2 and weakly positively correlated with Axis 1 in midseason of both years (Figure 4).

Elevation, proportion of prairie at 500 m and 1000 m, proportion of forest at 500 m and 1000 m, and proportion of introduced grasslands at 500 m and 1000 m were each negatively correlated with Axis 1 in the species-remnant-landscape triplots (Table 6, Figure 4). The proportion of agriculture at 500 m and 1000 m was positively correlated with both axes. Variables measured at different radii were collinearly related; in principal component analysis, species gradients are not constrained by environmental variables (i.e., indirect gradient analysis), allowing examination of putative relationships without affecting the ordination (Lepš and Šmilauer 2003). Relative position and length of landscape vectors to prairie remnants reflects observed landscape context; e.g., higher elevation remnants are associated with higher proportions of forest, prairie, and semi-natural habitats, while lower elevation remnants are associated with agriculture-dominated landscapes.

Univariate correlation analysis (N = 5)showed significant positive correlations between Shannon diversity index and the proportion of agriculture at 500 m during midand late-season 2002 (R = 0.95, $p \le 0.01$; R =0.93, $p \leq 0.01$, respectively), and positive but nonsignificant correlations between community evenness and the proportion of agriculture at 500 m during mid-season of both years ($R = 0.82, p \le 0.1; R = 0.94, p \le$ 0.1, respectively). Forest was significantly correlated with species richness during earlyseason 2003 at 500 m and 1000 m (R = 0.95, p = 0.01; R = 0.88, p = 0.05, respectively).

Discussion

Historical and current community composition

The number of species (10) and abundance (1,192) of bumble bees captured during the study indicate that the Palouse prairie remnants continue to support a diverse bumble bee fauna. Ten of the 15 species historically recorded from Whitman and Latah Counties were detected in this study. The total species richness reported here is relatively high compared to similar studies in the western US and Midwest prairies. For example, research in the highly fragmented prairie ecosystems of Iowa found five bumble bee species in hill prairie remnants (Hendrix et al. 2010) and eight species in tall grass prairie remnants (Hines and Hendrix 2005). Similarly, a three-year survey of bee associates of flowering Astragalus and Onobrychis in eastern Washington located relatively close to the Palouse identified eight bumblebee species (Clement et al. 2006, but see Kimoto et al. 2012). Direct comparison of bumble bee fauna among studies is difficult, however, because sampling methodologies and effort differ markedly, and these factors affect all measures of biological diversity (Magurran 2004).

Of the five species that were historically present on the Palouse yet absent in this study, the lack of *B. occidentalis* is striking. Its absence mirrors recent surveys that found a broad geographic decline in the species across the western USA (Cameron et al. 2011). In fact, the most recent historical record for *B. occidentalis* on the Palouse is from 1977, indicating a long absence of this previously abundant bumble bee (National Pollinating Insect Database 2011). Four other species that were not detected during the study but are known from the Palouse bioregion include *B. flavifrons, B. melanopygus, B. mixtus*, and *B.*

vagans (Table 4). These species were historically rare in the Palouse bioregion, so their absence from this study is not surprising. It is not clear from historical records if these species would even be expected in Palouse grassland habitats. B. melanopygus, B. flavifrons, and B. mixtus are more closely associated with the intermountain coniferous forests typical of eastern Latah County (Hobbs 1967; Strange, unpublished data). None of these four species have been recorded for some time on the Palouse, with the latest records for any of them occurring in 1954 (National Pollinating Insect Database 2011). In contrast, B. vagans is known to occur in grassland-forest interfaces (Hobbs 1967).

A species that was captured in surprisingly low numbers is *B. bifarius*, given its general abundance throughout the intermountain west (Cameron et al. 2011). In contrast, B. rufocinctus was more abundant in the samples collected than expected (Table 4). High relative abundances of *B. rufocinctus* is atypical of bumble bee assemblages in the western USA (Clement et al. 2006; Strange unpublished data), and its numerical dominance in this study is intriguing. This species is opportunistic in nest site selection, exploiting both subterranean environments such as abandoned rodent burrows, and epigeic habitats such as dry grass clumps (Macfarlane et al. 1994). This may be advantageous on the Palouse, particularly in habitats with coarse soils and limited rodent activity, and such nest-seeking behavior may explain its prominence in these collections.

Some of the differences in historical vs. observed species presence may also be a result of biases introduced by the study. These data include only a limited number of native prairie remnants and excluded human-altered landscapes, riparian corridors, and forested foothills, which may have biased the sample towards the collected species. Moreover, the historical records are based on many years of data compared with only two for the current study, and they derive from a broader suite of sampling methods than the pitfall method used in this study. Biases associated with pitfall trapping of epigeal fauna are widely acknowledged, yet as with most taxa (Spence and Niemela1994; Work et al. 2002), the capture efficiency of pitfall traps for bees is unknown. Pitfall traps are essentially similar to pan traps, with the latter method frequently used to sample bee communities. Pan traps typically use soapy water as a preservative and are installed at or above ground level. Pan color can have measurable effects on the bee fauna captured (Leong and Thorp 1999; Toler et al. 2005) and is known to result in taxonomic biases (Toler et al. 2005). Some studies have demonstrated that pan traps are less effective than netting when floral resources are abundant (Cane et al. 2000; Roulston et al. 2007; Wilson et al. 2008). The white trap color and propylene glycol preservative used in this study may have influenced capture rates in unknown ways. A limited net survey conducted during summer months subsequent to this study found slightly different dominance structure in the bee community; e.g., at Kramer Prairie during 2007, Strange (unpublished data) detected more queens of B. nevadensis and B. fervidus than of any other species, including B. rufocinctus, while at Smoot Hill during 2008 results were more comparable to the current study. Other authors have found that pan traps yield lower numbers of bumble bee species than sweep nets (see Wilson et al. 2008), and that large bees such as bumble bees can be poorly represented in such traps. Nevertheless, net surveys have limitations (collector bias among them) as well, making results difficult to compare short of rigorous pairwise trials.

Abundance and caste composition

The lack of significant effect of sampling season on mean bumble bee abundance may be attributed to temporal variability of the catch data. The systematic sampling method used allowed a rigorous, regular sample over the course of the study. However, sampling on a calendar schedule increases sample variance caused by differences in weather and bee activity among dates, and perhaps by differences in sample size between seasons. Nevertheless, patterns typical of bumble bee phenology and colony cycles are apparent in the data. Bumble bees are eusocial bees that form colonies comprised of 20 to more than 300 individuals (Macfarlane et al. 1994; Kearns and Thomson 2001). Colonies are not maintained throughout the year, but are initiated each spring by overwintered gravid queens. Hence, populations tend to be low in the early-season when queens become active and establish nests (early June and before), high during mid-season when workers, males and new queens have emerged and are active (mid June-August), and again low during the late-season (late August-September). This general pattern is reflected in the data, although dominance of the catch by *B. rufocinctus* and inconsistent numbers of other species across the two sample years tended to obscure species-specific variability. Furthermore, a surge of B. rufoqueens—generally a cinctus late-spring species in other regions (Hobbs 1966; Colla and Dumesh 2010)-at one site during the 6-8 May sample period are a testament to the importance of seasonal and site variability. It should be noted that since the earliest sample was collected on 23 May 2003, the data presented here underestimate abundance of species active in the early spring and limit the overall description of Bombus seasonality. Species that may have been more abundant and active in the early spring before sampling commenced include *B. bifarius*, *B. huntii*, and *B. griseocollis* (Hobbs 1966, 1967; Thorp et al. 1983; O'Donnell et al. 2000; Kearns and Thompson 2001).

Even with the limitations of the dataset, it is apparent that both bumble bee abundance and caste proportions differed appreciably between years. Approximately half as many bees were captured in the second year of the study than in the first, and the proportion of males captured in the second year was also much higher. Why abundance and caste proportions differed so strongly between years is unclear. A large number of bees including queens were captured during the study, raising the possibility that intensive sampling in 2002 affected populations in 2003. However, while intensive sampling could have reduced bee populations overall, it is not clear that this would have impacted caste proportions, particularly since numerous queens were trapped in both years (Figure 2).

One potential explanation for the preponderance of males in 2003 could be early transition to haploid egg production, presumably to increase mating success by producing numerous males (Bourke and Ratnieks 2001). Laboratory evidence indicates that extended diapause can stimulate this transition, although other factors, such as the emergence order of reproductives, play a significant role (Beekman and Van Stratum 2000; Duchateau et al. 2004). Data for other taxa (e.g., Carabidae) collected during this study indicate that a long, cold spring in 2003 depressed insect populations overall (Hatten et al. unpublished data) and likely extended diapause, possibly explaining both reduced bumble bee abundance and the high proportion of males in 2003.

Site-specific differences and landscape-level patterns

Mean differences in bumble bee populations among remnants were generally not significant. The patchy distribution of bumble bees can inflate sample variances, and aggregating species counts across dates may have masked habitat effects. Furthermore, most species were too scarce in this study to detect strong differences among remnants. However, when examined independently of other species, mean abundance of the most abundant species (e.g., *B. rufocinctus*) was found to differ significantly among remnants, indicating that populations of some species are structured by remnant or landscape characteristics.

Patterns were more readily detectable at the community level than at the species level. Species richness was generally highest in eastern remnants, while peak diversity (Shannon diversity index or Simpson's index) was always highest in western remnants (especially Kramer Prairie and Rose Creek). Such patterns could be attributable in part to landcontext. scape Bee assemblages were correlated in principal component analysis with proportion of prairie, forest and/or introduced perennial grasslands in the matrix surrounding higher elevation remnants, and proportion of agriculture surrounding lower elevation remnants. Elevation was also correlated with species assemblage, although less consistently than land-cover types. Landcover variables and other important remnant characteristics (e.g., soil type and plant communities) are likely confounded. These variables were not tested explicitly in this study, primarily because detailed or appropriately scaled data are not available for all remnants. For example, data on floral diversity was not available for Rose Creek, and while soil types reported in Table 1 are derived from the most recent soil atlases, soil map units are at too coarse a scale to correlate with bumble bee community structure. The lower elevation remnants (Kramer Prairie and Rose Creek) are characterized by less gravelly soils, which certainly influence plant communities (Hanson et al. 2008) and perhaps ground-nesting rodents, which provide nests for many bumble bee species.

Correlations between landscape variables and bees must be considered cautiously, however, given the limited number of remnants sampled and inconsistent seasonal replication during the study. Nevertheless, observed patterns are suggestive of habitat selection by bumble bees on the Palouse. The forest-associated prairie remnants tend to be in landscapes with more frequent patches of natural habitat where conifer-shrub associations frequently intergrade with the bunchgrass-forb prairie remnants (Daubenmire 1970). This may increase effective patch size of prairie remnants by creating habitat and connectivity for bumble bees, supporting species otherwise more sensitive to habitat loss and thus higher species richness in these remnants. Bee species richness has been strongly correlated with both habitat size and connectivity (Steffan-Dewenter and Tscharntke 1999: Steffan-Dewenter 2003). Correlations observed at the 500 m radius were stronger than at 1000 m, which is consistent with general findings that landscape resources influence bumble bees and other bee populations most strongly at relatively local scales (Steffan-Dewenter et al. 2002; Hines and Hendrix 2005; Ricketts et al. 2008).

Lower elevation remnants sampled in the study were more isolated within the agricultural matrix, with a cropland dominated by wheat (both winter and spring wheat) and selffertilizing legume crops (especially spring peas during the study period). Bumble bee species can thrive in agroecosystems that offer

flowering crops and nesting sites (Carvell et al. 2007; Broussard et al. 2011), and some open grassland species are adept at utilizing the small-scale resource elements that agricultural matrices provide (Diekötter et al. 2006). Local bumble bee communities could be sustained by the agricultural matrix, as evidenced by the higher diversity metrics seen in the lower-elevation remnants. However, this matrix likely provides only limited resources for bees given its prevalence of non-pollen or nectar producing crops, suggesting that bumble bee persistence is a function of the presence of weeds and native plants along roads and crop margins and/or resources available within the remnants. The later is most probable because floral diversity of grass/forb-dominated plant communities has been shown to be rich and to exceed that of shrub-dominated communities of Palouse Prairie (Hanson et al. 2008). Futhermore, diversity of flora is known to correlate with bumble bee diversity (Hendrix et al. 2010). Bumble bee community composition varied among remnants over the season. Initially,

among remnants over the season. Initially, community composition of eastern remnants was influenced by higher abundance of *B. appositus, B. huntii, B. rufocinctus,* and *B. insularis,* while western remnants had higher catches of *B. griseocollis, B. nevadensis,* and *B. fervidus* (Figure 4C). This pattern weakened somewhat as relative abundance patterns shifted and more species associated with eastern remnants were detected in western remnants (Figure 4A, D). This shift was strongest for Smoot Hill during the midseason as the bumble bee community began to resemble more closely those from Tomer Butte and Paradise Ridge.

The observed shifts in mid-season community composition and species richness may reflect differences in geography and flora among remnants. Tomer Butte is west-facing, and appears to have locally accelerated floral phenology compared to the northwest facing Smoot Hill or the topographically diverse, higher elevation Paradise Ridge, perhaps providing conditions favorable for early season colonization and foraging. Smoot Hill is comprised of a mix of soil types (e.g., Tekoa gravelly silt loam and Palouse silt loam) and a topography conducive to seeps, forbs, and diverse woody species (e.g., rose, service berry, snowberry, and choke cherry), creating a unique microclimate and a prolonged bloom relative to Tomer Butte and potentially sustaining bumble bee activity over a longer time period. While bumble bees are able to warm themselves and fly at low temperatures (Heinrich 1975), nesting and foraging activities are nevertheless influenced by temperature and microclimate, and site-level edaphic variability may account for some of the observed dynamics.

One of the bees associated with agricultural land cover in this study, B. fervidus, is of interest because it is thought to be the primary pollinator of Silene spaldingii S. Watson, listed as threatened under the Endangered Species Act. This plant species has a limited distribution on the Palouse, with only small populations occurring on habitats with deep, grassland soils (U.S. Fish and Wildlife Service 2007). S. spaldingii is partially selfcompatible but also dependent upon pollinaespecially *B. fervidus*, for fruit tors. development and seed set (Lesica 1993; Lesica and Heidel 1996). Among the remnants sampled, S. spaldingii is only known to occur in Kramer Prairie and Smoot Hill, both sites where the highest populations of *B. fervidus* were detected in this study, albeit in low numbers. While these data provide evidence that B. fervidus and S. spaldingii co-occur in prairie in the study area, additional studies would be required to elucidate plant-pollinator relationships.

Conclusions

Bumble bee conservation has become a significant concern in Europe and North America, particularly in fragmented ecosystems such as the Palouse. Bumble bee conservation planning in many ecosystems is limited by poor understanding of species composition, faunal changes over time and how communities persist in fragmented ecosystems, requiring insights from community, landscape, and molecular ecology. The results presented here are drawn from a sample of five prairie remnants and an atypical bee sampling method. Nevertheless, these data suggest that Palouse prairie remnants continue to harbor diverse bumble bee communities, and offer insights that can inform further study and conservation planning on the Palouse. Perhaps chief among these is that potential differences in bumble bee assemblages among remnants appear to be linked to landscape context and site-level characteristics, and such variability should be explicitly examined in further studies and considered when conducting conservation planning.

Acknowledgments

We thank Jacie and Wayne Jensen, Donald Olsen, Lewis Paine, Al Black, Ben Zamora, and the Nature Conservancy of Washington for providing access to property and encouragement during the study. We are grateful to Harold Ikerd, Alexis Sarah, Rhea Hatten, Amanda Nelson, Kaile Adney, and Damon Huseby for lab and collection assistance. Comments from two anonymous reviewers significantly improved the manuscript. Funding for this research was in part provided by NSF-IGERT. This is a publication of the Idaho Agricultural Experiment Station.

References

Barker RJ. 1981. *Soil Survey of Latah County Area, Idaho*. United States Department of Agriculture, Soil Conservation Service.

Beekman M, Van Stratum P. 2000. Does diapause experience of bumblebee queens *Bombus terrestris* affect colony characteristics? *Ecological Entomology* 15: 1–6.

Biesmeijer JC, Roberts SP, Reemer M, Ohlemueller R, Edwards M, Peeters T, Schaffers A, Potts SG, Kleukers R, Thomas CD, Settele J, Kunin WE. 2006. Parallel declines in pollinators and insect-pollinated plants in Britain and the Netherlands. *Science* 313: 351–354.

Black AE, Strand E, Morgan P, Scott JM, Wright RG, Watson C. 1998. Land-use history at multiple scales: Implications for conservation planning. *Landscape and Urban Planning* 43: 49–63.

Bourke AFG, Ratnieks FLW. 2001. Kinselected conflict in the bumble-bee *Bombus terrestris* (Hymenoptera: Apidae). *Proceedings of the Royal Society of London, Series B* 268: 347–355.

Broussard M, Rao S, Stephen WP. 2011. Native bees, honeybees, and pollination in Oregon cranberries. *HortScience* 46(6): 885– 888.

Cameron SA, Lozier JD, Strange JP, Kock JB, Cordes N, Solter LF, Griswold TL. 2011. Patterns of widespread decline in North American bumble bees. *Proceedings of the National Academy of Sciences* 108: 662–667.

Cane JH, Tepedino VJ. 2001. Causes and ex-

tent of declines among native North American invertebrate pollinators: detection, evidence, and consequences. *Conservation Ecology* 5:1. Available online:

http://www.consecol.org/vol5/iss1/art1/

Cane JH, Minckley R, Kervin L. 2000. Sampling bees (Hymenoptera: Apiformes) for pollinator community studies: pitfalls of pantrapping. *Journal of the Kansas Entomological Society* 73: 208–214.

Carvell C, Meek WR, Pywell RF, Goulson D, Nowakowski M. 2007. Comparing the efficiency of agri-environment schemes to enhance bumble bee abundance and diversity on arable field margins. *Journal of Applied Ecology* 44: 29–40.

Clement SL, Griswold TL, Rust RW, Hellier BC, Stout DM. 2006. Bee associates of flowering *Astragalus* and *Onobrychis* genebank accessions at a Snake River site in eastern Washington. *Journal of the Kansas Entomological Society* 79: 254–260.

Colla SC, Dumesh S. 2010. The Bumble bees of Southern Ontario: Notes on Natural History and Distribution. *Journal of the Entomological Society of Ontario* 141: 39–68.

Daubenmire R. 1970. Steppe vegetation of Washington. *Washington State University Agricultural Experimental Station Technical Bulletin* 62.

Diekötter T, Walther-Hellwig K, Conradi M, Suter M, Frankl R. 2006. Effects of landscape elements on the distribution of the rare bumblebee species *Bombus muscorum* in an agricultural landscape. *Arthropod Diversity and Conservation* 1: 43–54. Donaldson NC. 1980. *Soil Survey of Whitman County, Washington*. Washington Department of Agriculture, Soil Conservation Service.

Donovan SM, Looney C, Hanson T, Sánchez de León Y, Wulhorst JD, Eigenbrode SD, Jennings M, Johnson-Maynard J, Bosque-Pérez NA. 2009. Reconciling social and biological needs in an endangered ecosystem: the Palouse as a model for bioregional planning. *Ecology and Society* 14 (1): 9. Available online:

http://www.ecologyandsociety.org/vol14/iss1/ art9/

Duchateau MJ, Velthius HHW, Boomsma JJ. 2004. Sex ratio variation in the bumblebee *Bombus terrestris. Behavioral Ecology* 15: 71–82.

Goulson D, Lye GC, Darvill B. 2008. Decline and conservation of bumble bees. *Annual Review of Entomology* 53: 193–201.

Grixti JC, Wong LT, Cameron SA, Favret C. 2009. Decline of bumble bees (*Bombus*) in the North American Midwest. *Biological Conservation* 142: 75–84.

Hanson T, Sánchez-de León Y, Johnson-Maynard J, Brunsfeld S. 2008. The influence of soil and site characteristics on Palouse prairie plant communities. *Western North American Naturalist* 68: 231–240.

Hatten TD, Eigenbrode SD, Bosque-Pérez NA, Gebbie S, Merickel F, Looney C. 2004. Influence of matrix elements on prairieinhabiting Curculionidae, Tenebrionidae and Scarabaeidae in the Palouse. In: Egan D, Harrington JA, Editors. *Proceedings of the 19th North American Prairie Conference: the conservation legacy lives on...University of*

Wisconsin-Madison, August 8-12, 2004. pp. 101–108. University of Wisconsin-Madison.

Hendrix SD, Kwaiser KS, Heard SB. 2010. Bee communities (Hymenoptera: Apoidea) of small Iowa hill prairies are as diverse and rich as those of large prairie preserves. *Biodiversity and Conservation* 19: 1699–1709.

Heinrich B. 1975. Thermoregulation in bumble bees. II. Energetics of warm-up and free flight. *Journal of Comparative Physiology* 96: 155–166.

Hines HM, Hendrix SD. 2005. Bumble bee (Hymenoptera: Apidae) diversity and abundance in tallgrass prairie patches: effects of local and landscape floral resources. *Environmental Entomology* 34: 1477–1484.

Hobbs GA. 1966. Ecology of species of *Bombus* Latr. (Hymenotpera: Apidae) in southern Alberta. V. Subgenus *Subterraneobombus* Vogt. *Canadian Entomologist* 98: 288–294.

Hobbs GA. 1967. Ecology of species of *Bombus* (Hymenotpera: Apidae) in southern Alberta. VI. Subgenus *Pyrobombus*. *Canadian Entomologist* 99: 1271–1292.

Kearns CA, Thomson JD. 2001. *The Natural History of Bumble bees: A Sourcebook For Investigations*. University Press of Colorado.

Kimoto C, DeBano SJ, Thorp RW, Rao S, Stephen WP. 2012. Investigating temporal patterns of a native bee community in a remnant North American bunchgrass prairie using blue vane traps. *Journal of Insect Science* 12:108. Available online: http://www.insectscience.org/12.108

Knight, ME, Martin AP, Bishop S, Osborne JL, Hale RJ, Sanderson RA, Goulson D. 2005.

An interspecific comparison of foraging range and nest density of four bumblebee (*Bombus*) species. *Molecular Ecology* 14: 1811–1820.

Leong JM, Thorp RW. 1999. Colour-coded sampling: the pan trap colour preferences of oligolectic and nonoligolectic bees associated with a vernal pool plant. *Ecological Entomology* 24: 329–335.

Lepš J, Šmilaur P. 2003. *Multivariate Analysis of Ecological Data using CANOCO*. Cambridge University Press.

Lesica P. 1993. Loss of fitness resulting from pollinator exclusion in *Silene spaldingii* (Car-yophyllaceae). *Madroño* 40: 193–201.

Lesica P, Heidel B. 1996. *Pollination Biology* of <u>Silene spaldingii</u>. Montana Natural Heritage Program.

Lichthardt J, Moseley RK. 1997. *Status and Conservation of the Palouse Grassland in Idaho*. Conservation Data Center, Idaho Department of Fish and Game.

Looney C, Caldwell BT, Eigenbrode SD. 2009. When the prairie varies: the importance of site characteristics for strategising insect conservation. *Insect Conservation and Diversity* 2: 243–250.

Looney C, Eigenbrode SD. 2011. Landscapelevel effects on Cynipid component communities of "orphaned" native shrubs. *Journal of Insect Conservation* 15: 695–706.

Looney C, Eigenbrode SD. 2012. Characteristics and distribution of Palouse prairie remnants: Implications for conservation planning. *Natural Areas Journal* 32: 75–85.

Losey JE, Vaughn M. 2006. The economic value of ecological services provided by insects. *BioScience* 56: 311–323.

Lozier JD, Cameron SA. 2009. Comparative genetic analyses of historical and contemporary collections highlight contrasting demographic histories for the bumble bees *Bombus pensylvanicus* and *B. impatiens* in Illinois. *Molecular Ecology* 18: 1875–1886.

Macfarlane RP, Patten KD, Royce LA, Watt BKW, Mayer DF. 1994. Management potential of sixteen North American bumble bee species. *Melanderia* 50: 1–12.

Magurran AE. 2004. *Measuring Biological Diversity*. Blackwell Publishing.

Michener CD. 2007. *The Bees of the World,* Second Edition. The John Hopkins University Press.

National Pollinating Insects Database. 2011. United States Department of Agriculture, Agriculture Research Service, Bee Biology and Systematics Laboratory, Logan, Utah.

Nielsen-Pincus M, Goldberg CS, Pocewicz A, Force JE, Waits LP, Morgan P, Vierling L. 2010. Predicted effects of residential development on a northern Idaho landscape under alternative growth management and land protection policies. *Landscape and Urban Planning* 94: 255–263.

Noss RF, Laroe FT III, Scott JM. 1995. Endangered ecosystems of the United States, a preliminary assessment of loss and degradation. US National Biological Service Biological Report 28.

O'Donnell S, Reichardt M, Foster R. 2000. Individual and colony factors in bumble bee division of labor (*Bombus bifarius nearcticus* Handl; Hymenoptera, Apidae). *Insectes Sociaux* 47: 164–170.

Orr WN, Orr EL. 2002. *Geology of the Pacific Northwest*, second edition. Waveland Press.

Pocewicz A, Morgan P, Eigenbrode SD. 2009. Local and landscape effects on butterfly density in northern Idaho grasslands and forests. *Journal of Insect Conservation* 13: 593–601.

Ricketts TH, Regetz J, Steffan-Dewenter I, Cunningham SA, Kremen C, Bogdanksi A, Gemmill-Herren B, Greenleaf SS, Klein AM, Mayfield MM, Morandin LA, Ochieng A, Viana BF. 2008. Landscape effects on crop pollination services: are there general patterns? *Ecology Letters* 11: 499–515.

Robertson KR, Anderson RC, Schwartz MW. 1997. The tallgrass prairie mosaic. In: Schwartz MW, Editor. *Conservation In Highly Fragmented Ecosystems*. pp. 55–87. Chapman and Hall.

Roulston TH, Smith SA, Brewster AL. 2007. A comparison of pan trap and intensive net sampling techniques for documenting a bee (Hymenoptera: Apiformes) fauna. *Journal of the Kansas Entomological Society* 80: 179– 181.

Samson F, Knopf F. 1994. Prairie conservation in North America. *BioScience* 44: 418– 421.

Samways MJ. 2005. *Insect Diversity Conservation*. Cambridge University Press.

Sánchez-de León Y, Johnson-Maynard J. 2009. Dominance of an invasive earthworm in native and non-native grassland ecosystems. *Biological Invasions* 11: 1393–1401. SAS Institute. 2001. *JMP 9.02*. SAS Institute Inc.

Smith DD. 1998. Iowa prairie: Original extent and loss, preservation and recovery attempts. *Journal of the Iowa Academy of Science* 105: 94–108.

Spence JR, Niemelä JK. 1994. Sampling carabid assemblages with pitfall traps: The madness and the method. *Canadian Entomologist* 126: 881–894.

Steffan-Dewenter I. 2003. Importance of habitat area and landscape context for species richness of bees and wasps in fragmented orchard meadows. *Conservation Biology* 17: 1036–1044.

Steffan-Dewenter I, Tscharntke T. 1999. Effects of habitat isolation on pollinator communities and seed set. *Oecologia* 121:432–440.

Steffan-Dewenter I, Münzenberg U, Bürger C, Thies C, Tscharntke T. 2002. Scale-dependent effects of landscape context on three pollinator guilds. *Ecology* 83: 1421–1432.

Ter Braak CJF, Smilauer P. 2002. *CANOCO Reference manual and CanoDraw for Window's User's guide: software for canonical community ordination*, version 4.5. Microcomputer Power.

Thorp RW, Horning DS, Dunning LL. 1983. Bumble bees and cuckoo bees of California (Hymenoptera: Apidae). *Bulletin of the California Insect Survey* 23: 1–79.

Tisdale EW. 1961. Ecologic changes in the Palouse. *Northwest Science* 35:134–138.

Toler TR, Evens EW, Tepedino VJ. 2005. Pan-trapping for bees (Hymenoptera: Apiformes) in Utah's West Desert: the importance of color diversity. *Pan-Pacific Entomologist* 81: 103–113.

Tscharntke T, Steffan-Dewenter I, Kruess A, Thies C. 2002. Contribution of small habitat fragments to conservation of insect communities of grassland-cropland landscapes. *Ecological Applications* 12: 354–363.

U.S. Fish and Wildlife Service. 2007. *Recovery Plan for <u>Silene spaldingii</u> (Spalding's Catchfly)*. U.S. Fish and Wildlife Service.

Vamosi JC, Knight TM, Steets JA, Mazer SJ, Burd M, Ashman T. 2006. Pollination decays in biodiversity hotspots. *Proceedings of the National Academy of Sciences* 103: 956–961.

Walther-Hellwig K, Frankl R. 2000. Foraging habitats and foraging distances of bumblebees, *Bombus* spp. (Hym., Apidae), in an agricultural landscape. *Journal of Applied Entomology* 124: 299–306.

Weddell BJ, Lichthardt J. 1998. Identification of conservation priorities for and threats to Palouse grassland and canyon grassland remnants in Idaho, Washington and Oregon. *Idaho Bureau of Land Management Technical Bulletin* 98–13.

Wilson JS, Griswold T, Messinger OJ. 2008. Sampling bee communities (Hymenoptera: Apiformes) in a desert landscape: Are pan traps sufficient? *Journal of the Kansas Entomological Society* 81: 288–300.

Work TT, Buddle CM, Luisiana M, Korinus LM, Spence JR. 2002. Pitfall trap size and capture of three taxa of litter-dwelling arthro-

pods: Implications for biodiversity studies. *Environmental Entomology* 31: 438–448.

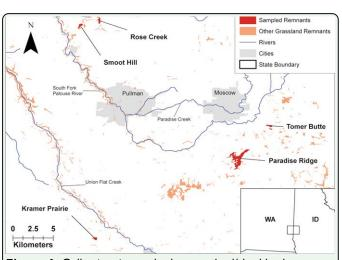
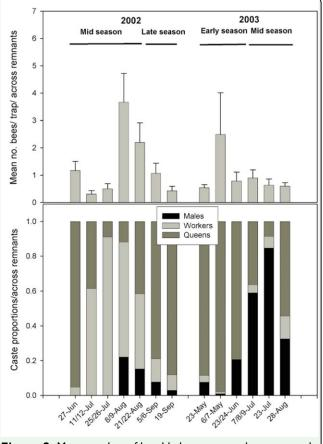
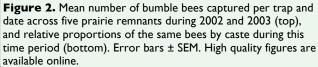
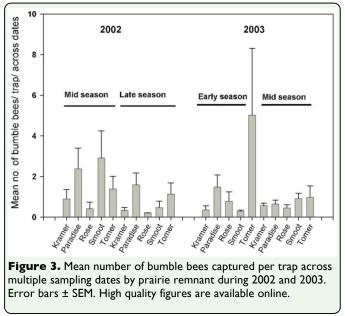


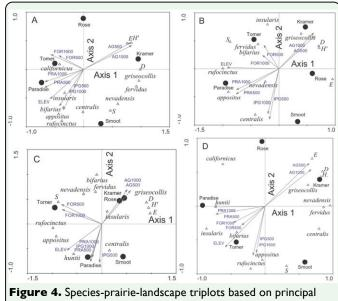
Figure 1. Collecting sites and other grassland/shrubland remnants in the southern part of the Palouse Prairie. High quality figures are available online.

Journal of Insect Science | http://www.insectscience.org









component analysis of the bumble bee community found in Palouse prairie remnants of northwestern Idaho and eastern Washington during the mid-season (A) and late-season (B) of 2002, and the early-season (C) and mid-season (D) of 2003. S = species richness, E = community evenness, D = Simpson Index, and H' = Shannon Index. High quality figures are available online.